

# Kittitas County Community Development Services

Darryl Piercy, Director

#### MEMORANDUM

TO:

Encompass Engineering & surveying, authorized agent for Laurin Mellergaard.

applicant

FROM:

Dan Valoff, Staff Planner

DATE:

February 21, 2007

SUBJECT:

Mellergaard SEG-07-04

DESCRIPTION:

Administrative Segregation in the Forest & Range Zone.

**PARCEL** 

NUMBER:

17-18-21000-0002

Kittitas County Community Development Services has reviewed the proposed Administrative Segregation application and hereby grants:

#### FINAL APPROVAL

Pursuant to Kittitas County Subdivision Code Chapter 16, please note the following items must be completed to complete the process.

- 1. Full year's taxes need to be paid for all tax parcel numbers per requirement of the Kittitas County Treasurer's office. The Treasurer's office will need to sign off on the attached Parcel Segregation/Boundary Line Adjustment form prior to applicant submittal to the Assessor's office. After which, the complete application packet will need to be submitted to the Assessor's office for further processing.
- 2. Please refer to the attached Kittitas County Public Works Memo for additional information.

Attachments: Approved SEG Application and maps

Preliminary Segregation drawing

Legal descriptions

FEES:

\$425 Administrative Segregation per page \$100 Major Boundary Line Adjustment per page \$50 Minor Boundary Line Adjustment per page \$50 Combination

KITTITAS COUNT ELLENSBURG, WA 98926

Assessor's Office County Courthouse Rm.101

Planning Department County Courthouse Rm. 182

FFB 0 9 2007 Treasurer's Office S County Courthouse Rm. 102

REQUEST for PARCEL SEGREGATION and BOUNDARY LINE ADJUSTMENTS

	nning Department and Treasurer's Office. It will not be a	ccepted by the Assessor's Office until fully complete
LAURIN MELLERGAARD Applicant's Name		ASS ENG & SURVEYING
CLE ELUM	Address WA 98926	
City	State, Zip Code	9
Phone (Home) Original Parcel Number(s) & Acreag	Phone (Work)  ge Action Requested	New Acreage
(1 parcel number per line)	SEGREGATED INTO 9 LOTS	(Survey Vol, Pg)
17-18-21000-0002 320 ACRES	"SEGREGATED" FOR MORTGAGE PURPOSES ONLY SEGREGATED FOREST IMPROVEMENT SITE	8 PARCELS AT 20 ACRES
	ELIMINATE (SEGREGATE) MORTGAGE PURPOSE ONLY PARCEL BOUNDARY LINE ADJUSTMENT	1 PARCEL AT 160 ACRES
	BETWEEN PROPERTY OWNERS  BOUNDARY LINE ADJUSTMENT BETWEEN PROPERTIES IN SAME OWNERSHIP COMBINED AT OWNERS REQUEST	
Applicant is:Owner	PurchaserLessee	√ 9ther
U	Treasurer's Office Review	
ax Status:	By: Kittitas County Treasu	rer's Office
	Date:	
) This segregation meets the req	Planning Department Review uirements for observance of intervening ov	vnership.
) This segregation does meet Kitt	titas County Code Subdivision Regulations	(Ch. 16.04 Sec)
Deed Recolding vol. Pag	titas County Code Subdivision Regulations geDate **Survey Require	d. Vos
) This "segregation" is for Mortgag	ge Purposes Only/Forest Improvement Sit	"Segregated" let abell not be
ard #:	Parcel Creation Date:	
st Split Date:	_ Current Zoning District: 1	Forest & Range
view Date: <u>2-21-07</u>	By: an Valot	
Gurvey Approved: 2-21-07	By: Oun Naboff	

Notice: Kittitas County does not guarantee a building site, legal access, available water, or septic areas for parcels receiving approval for BLA's or segregation. Please allow 3-4 weeks for processing.

Tax Receipt AMY J. MILLS ROLL YEAR 2007 TYPE OF TAX Kittitas County Treasurer REAL 205 W 5th Ave Suite 102 TAX DISTRICT Ellensburg, WA 98926 (509)962-7535

LEGAL ACRES 320.00, CD. 8275; SEC. 21; TWP. 17; RGE. 18; ALL W 1/2

INSTALLMENT INTEREST	34.81
TOTAL COLLECTED	34.81

PARCEL # 228833 PAID BY MELLERGAARD, LAURIN DATE OF PAYMENT 02/26/2007 RECEIPT # 2007-0059768 LOAN PAYMENT CODE METHOD CHECK PAYMENT FULL Allyson INITIALS CHECK # 4086

MELLERGAARD, LAURIN ETUX

751 MELLERGAARD RD ELLENSBURG WA 98926

COMMENTS

# Tax Receipt

AMY J. MILLS ROLL YEAR 2007 Kittitas County Treasurer TYPE OF TAX 205 W 5th Ave Suite 102 TAX DISTRICT REAL 2 Ellensburg, WA 98926 (509)962-7535 LEGAL ACRES 320.00, CD. 8275; SEC. 21; TWP. 17; RGE. 18; ALL W 1/2

# Kittitas County Treasurer

INSTALLMENT	34.81
TOTAL COLLECTED	34.81

PARCEL # 228833 PAID BY MELLERGAARD, LAURIN DATE OF PAYMENT 02/26/2007 RECEIPT # 2007-0059768 LOAN PAYMENT CODE METHOD CHECK PAYMENT FULL INITIALS Allyson

4086

CHECK #

MELLERGAARD, LAURIN ETUX

751 MELLERGAARD RD ELLENSBURG WA 98926

COMMENTS

	LOT A .48 cares
21) 26 LOT 47 20.84 cares	LOT 48 20.39 cores
LOT 49 20.72 cores	LOT 50 20.40 cares
LOT 51 20.60 cerce	LOT 52 20.41 cares
LOT 83 20.65 ceres	LOT 54 20.45 cores



LOT 47 OF THAT CERTAIN SURVEY AS RECORDED IN BOOK 32 OF SURVEYS, AT PAGES 55-62, UNDER AUDITOR'S FILE No. 200602080004, RECORDS OF KITTITAS COUNTY, STATE OF WASHINGTON, LOCATED IN THE WEST HALF OF SECTION 21, TOWNSHIP 17 NORTH, RANGE 18 EAST, W.M., IN THE COUNTY OF KITTITAS, STATE OF WASHINGTON.

**CONTAINING 20.84 ACRES** 







LOT 48 OF THAT CERTAIN SURVEY AS RECORDED IN BOOK 32 OF SURVEYS, AT PAGES 55-62, UNDER AUDITOR'S FILE No. 200602080004, RECORDS OF KITTITAS COUNTY, STATE OF WASHINGTON, LOCATED IN THE WEST HALF OF SECTION 21, TOWNSHIP 17 NORTH, RANGE 18 EAST, W.M., IN THE COUNTY OF KITTITAS, STATE OF WASHINGTON.

**CONTAINING 20.39 ACRES** 








LOT 49 OF THAT CERTAIN SURVEY AS RECORDED IN BOOK 32 OF SURVEYS, AT PAGES 55-62, UNDER AUDITOR'S FILE No. 200602080004, RECORDS OF KITTITAS COUNTY, STATE OF WASHINGTON, LOCATED IN THE SOUTHWEST QUARTER OF SECTION 21, TOWNSHIP 17 NORTH, RANGE 18 EAST, W.M., IN THE COUNTY OF KITTITAS, STATE OF WASHINGTON.

**CONTAINING 20.72 ACRES** 







LOT 50 OF THAT CERTAIN SURVEY AS RECORDED IN BOOK 32 OF SURVEYS, AT PAGES 55-62, UNDER AUDITOR'S FILE No. 200602080004, RECORDS OF KITTITAS COUNTY, STATE OF WASHINGTON, LOCATED IN THE SOUTHWEST QUARTER OF SECTION 21, TOWNSHIP 17 NORTH, RANGE 18 EAST, W.M., IN THE COUNTY OF KITTITAS, STATE OF WASHINGTON.

**CONTAINING 20.40 ACRES** 







LOT 51 OF THAT CERTAIN SURVEY AS RECORDED IN BOOK 32 OF SURVEYS, AT PAGES 55-62, UNDER AUDITOR'S FILE No. 200602080004, RECORDS OF KITTITAS COUNTY, STATE OF WASHINGTON, LOCATED IN THE SOUTHWEST QUARTER OF SECTION 21, TOWNSHIP 17 NORTH, RANGE 18 EAST, W.M., IN THE COUNTY OF KITTITAS, STATE OF WASHINGTON.

**CONTAINING 20.60 ACRES** 







LOT 52 OF THAT CERTAIN SURVEY AS RECORDED IN BOOK 32 OF SURVEYS, AT PAGES 55-62, UNDER AUDITOR'S FILE No. 200602080004, RECORDS OF KITTITAS COUNTY, STATE OF WASHINGTON, LOCATED IN THE SOUTHWEST QUARTER OF SECTION 21, TOWNSHIP 17 NORTH, RANGE 18 EAST, W.M., IN THE COUNTY OF KITTITAS, STATE OF WASHINGTON.

**CONTAINING 20.41 ACRES** 







LOT 53 OF THAT CERTAIN SURVEY AS RECORDED IN BOOK 32 OF SURVEYS, AT PAGES 55-62, UNDER AUDITOR'S FILE No. 200602080004, RECORDS OF KITTITAS COUNTY, STATE OF WASHINGTON, LOCATED IN THE SOUTHWEST QUARTER OF SECTION 21, TOWNSHIP 17 NORTH, RANGE 18 EAST, W.M., IN THE COUNTY OF KITTITAS, STATE OF WASHINGTON.

**CONTAINING 20.55 ACRES** 








LOT 54 OF THAT CERTAIN SURVEY AS RECORDED IN BOOK 32 OF SURVEYS, AT PAGES 55-62, UNDER AUDITOR'S FILE No. 200602080004, RECORDS OF KITTITAS COUNTY, STATE OF WASHINGTON, LOCATED IN THE SOUTHWEST QUARTER OF SECTION 21, TOWNSHIP 17 NORTH, RANGE 18 EAST, W.M., IN THE COUNTY OF KITTITAS, STATE OF WASHINGTON.

**CONTAINING 20.45 ACRES** 







THE NORTHWEST QUARTER OF SECTION 21, TOWNSHIP 17 NORTH, RANGE 18 EAST, W.M., IN THE COUNTY OF KITTITAS, STATE OF WASHINGTON;

#### EXCEPT:

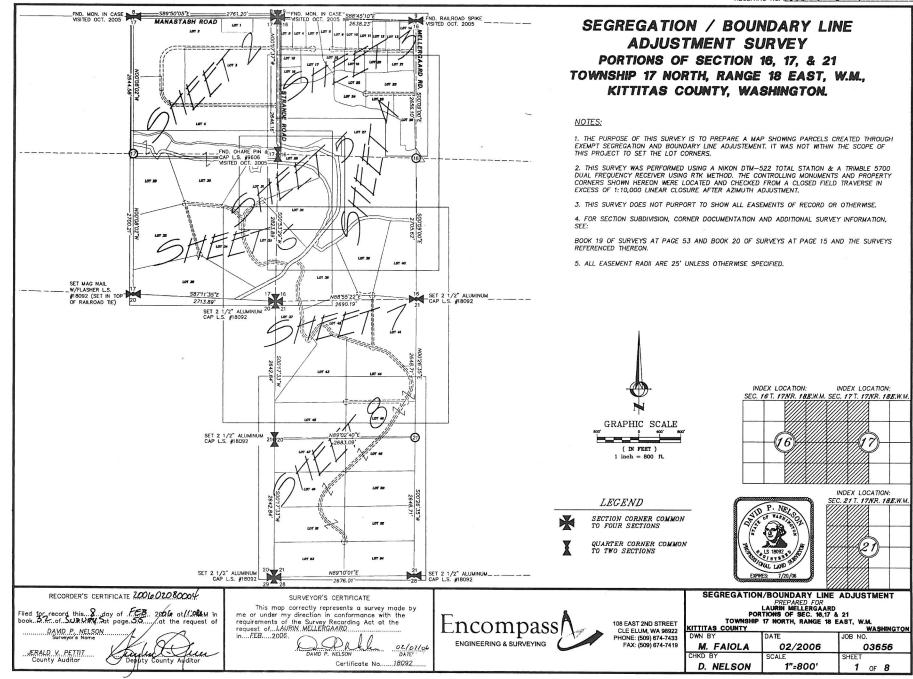
THAT PORTION OF SAID NORTHWEST QUARTER OF SAID SECTION 21, WHICH IS BOUNDED BY A LINE DESCRIBED AS FOLLOWS:

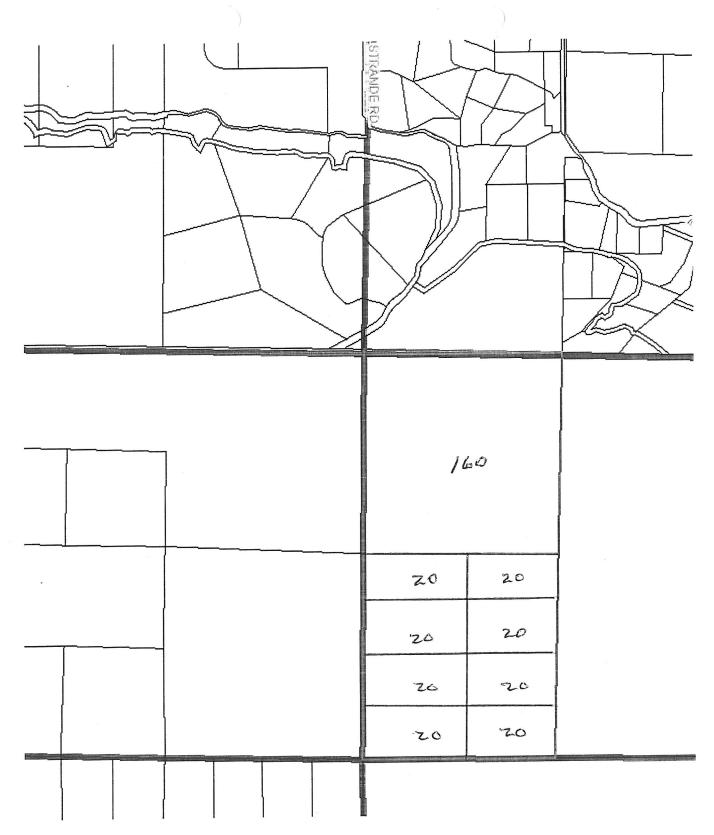
BEGINNING AT THE SOUTHEAST CORNER OF SAID NORTHWEST QUARTER OF SAID SECTION 21, SAID CORNER BEING THE TRUE POINT OF BEGINNING OF SAID LINE; THENCE NORTH 00°26'35" EAST, ALONG THE EAST BOUNDARY LINE OF SAID NORTHWEST QUARTER OF SAID SECTION 21, 22.95 FEET; THENCE SOUTH 89°12'55" WEST, 2682.99 FEET, TO A POINT ALONG THE WEST BOUNDARY LINE OF SAID NORTHWEST QUARTER OF SAID SECTION 21; THENCE SOUTH 00°17'33" WEST, ALONG SAID WEST BOUNDARY LINE, 30.95 FEET, MORE OR LESS, TO THE SOUTHWEST CORNER OF SAID NORTHWEST QUARTER OF SAID SECTION 21; THENCE NORTH 89°02'40" EAST, ALONG THE SOUTH BOUNDARY LINE OF SAID NORTHWEST QUARTER OF SAID SECTION 21, 2683.09 FEET, MORE OR LESS, TO THE TRUE POINT OF BEGINNING AND TERMINUS OF SAID LINE.

CONTAINING 161.48 ACRES









CDS 2 2 826		CASH RECEIPT  Received From Mellergaard  O49463		
	Suite #	Address TSI Mellerggard Rd Ellensburg WA 98926 Dollars \$ 4250		
	TITAS COI 411 N. Ruby LENSBURG,	For Admin Seg - Mellergaard  ACCOUNT HOW PAID 17 19.21000.00022		
2 2 2 2 2 2 2 2 2 2 2 2 2 2 2 2 2 2 2 2	E 4 J	ACCOUNT HOW PAID 1.18.21600.0002		
		BALANCE DUE MONEY ORDER CREDIT CARD		